


FOR LEASE :: 6363 CHRISTIE AVENUE, EMERYVILLE, CA

Commercial Space at the Pacific Park Plaza



CONTACT: KEVIN GORDON

510 898-0513 • kevin@gordoncommercial.com • DRE# 01884390





SIZE: ± 4,903 rsf

LEASE RATE: \$3.00 psf/month NNN

PROPERTY OVERVIEW

- Zoning: MUR (Mixed Use Residential)
- Retail or office use

PROPERTY FEATURES

- Ground floor commercial unit of a 30-story high-rise luxury condominium building with 585 residential units with spectacular views of the San Francisco Bay. Building amenities include: heated pool and spa, tennis courts, full-service gym, lounge and party areas, 24/7 security
- East-facing windows with floor-to-ceiling window line
- Vacant space with excellent natural light
- Parking available at the building
- 1 mile from City Sports Club, and John Muir Health/UCSF Health Outpatient Center
- Near many residential developments, several colleges including UC Berkeley, and major employers

LOCATION HIGHLIGHTS

Pacific Park Plaza boasts one of the East Bay's most desirable locations. Proximity to city marinas and parks, movie theaters, excellent shopping, world-class cuisine and live entertainment.

- 2 blocks from Emeryville Public Market, with, Peet's, Nabi Q, Shiba Ramen, Juice House Co., C Casa, Super Duper Burgers, Koja Kitchen, Pizzeria Mercato, and Mr. Dewie's Creamery
- 3 blocks to Amtrak train station
- Near Powell Street Plaza Shops with Trader Joe's, Petco, Jamba Juice, Old Navy, Marshalls, and Banana Republic
- Walk to Bay Street Shops with Apple Store, Athleta, Sephora AMC Theaters, Vans, Aldo Shoes, West Elm, Barnes & Noble, Victoria's Secret, Levi's Store, and Urban Outfitter
- 1.5 mile to East Bay Bridge Shopping area with IKEA, Target, Home Depot, Michaels, Office Depot, Best Buy, Pet Club, and Ulta Beauty
- Easy freeway accessibility to SF Bay Bridge, San Rafael Bridge, and MacArthur Maze corridor (80, 580, 980, 880, and 24)

WORLD-CLASS VIEWS OF THE SAN FRANCISCO SKYLINE AND GOLDEN GATE BRIDGE









- Excellent access to entire SF Bay Area
- Easy freeway access to 24, 80, 580, 980, 880
- Less than 10 minutes to BART via free shuttle "Emery Go Round" – bus stops at corner
- Near a variety of popular eateries including Rudy's Can't Fail Cafe, Chevys, Black Diamond Cafe, Emery Bay Cafe, Honor Kitchen & Cocktails, Peet's Coffee, Arizmendi Bakery & Pizzeria, Wally's Cafe, Monster Pho2, Lanesplitter Pub & Pizza, Crumble & Whisk, and Los Cantaros
- Close to IKEA, Nordstrom Rack, Ulta Beauty, Target, Home Depot, Michael's, Office Depot, Red Wing, Best Buy, Pak N Save, Starbucks, Petco, Gamestop, Bay Street, Powell Street shopping and Emeryville Public Market, Urban Outfitters, and Guitar Center

















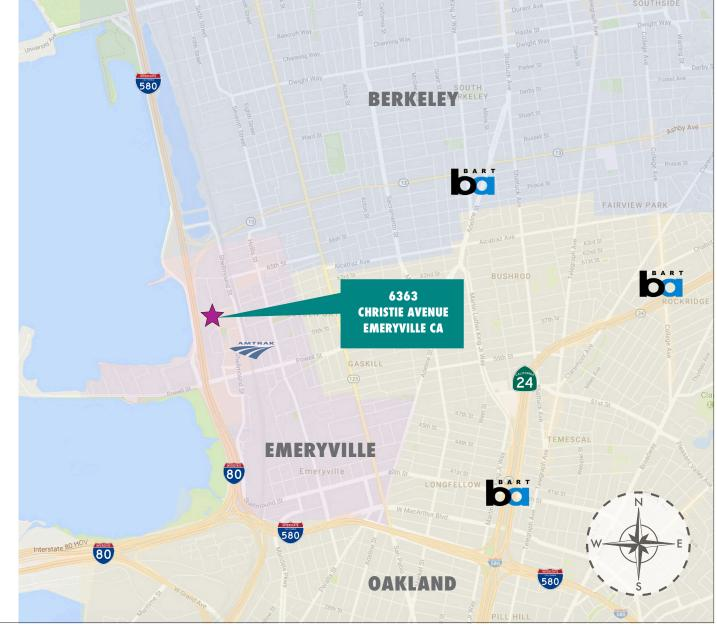




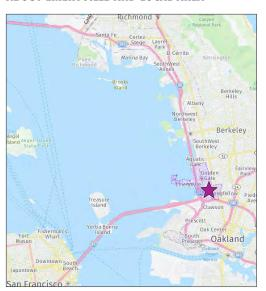








ABOUT EMERYVILLE AND LOCAL AREA



The City of Emeryville is located between Berkeley and Oakland, extending to the shore of San Francisco Bay. One square mile, in the center of the SF Bay Area urban core at the confluence of several major freeways and near 2 airports (10 miles to OAK and 20 miles to SFO). Proximity to San Francisco, UC Berkeley and Silicon Valley has been a catalyst for recent economic growth. Amtrak's Emeryville station serves California Zephyr, Coast Starlight, San Joaquin, and Capitol Corridor trains – with service to Seattle, Los Angeles and Chicago. Buses link the station with San Francisco. Across from the train station is Emeryville Public Market – a retail center with an assortment of casual eateries. Nearby Bay Street Shopping Center is an integrated part of the City's thriving retail and arts community. The Emeryville marina is

home to a mixed-use development including 2 marinas (one public, the other private), a park, the Watergate residential condominium community, a business park with several office buildings, and restaurants, including Chevys, and Hong Kong East Ocean Seafood Restaurant.

Located 2 miles west of the MacArthur BART. A free shuttle service, Emery Go-Round, serves MacArthur BART, Amtrak station, Bay Street shops, the Watergate complex, marina and other locations throughout the city and into Berkeley to Ashby BART. Freeway access to Emeryville is provided by Interstate 80, just north of where that freeway meets Interstate 880 and Interstate 580 – a major interchange known as MacArthur Maze.

• Population is estimated by General Plan to be 16,600 by 2030

DEMOGRAPHICS

Median Household Income\$109,960Median Age34.8College Degree84%

(Source: CoStar)

COMPANY HEADQUARTERS IN THE VICINITY

Clif Bar & Company

Pixar Animation Studios

Whole Foods Market (Regional)

Title Nine Sportswear

Bolt Threads

LeapFrog

TCHO Chocolate

F'real Foods

REBBL Drinks

Premier Nutrition Corporation

Meyer Sound Laboratories Inc.

Prime Roots

Bayer

Xoma

Novartis (Chiron)

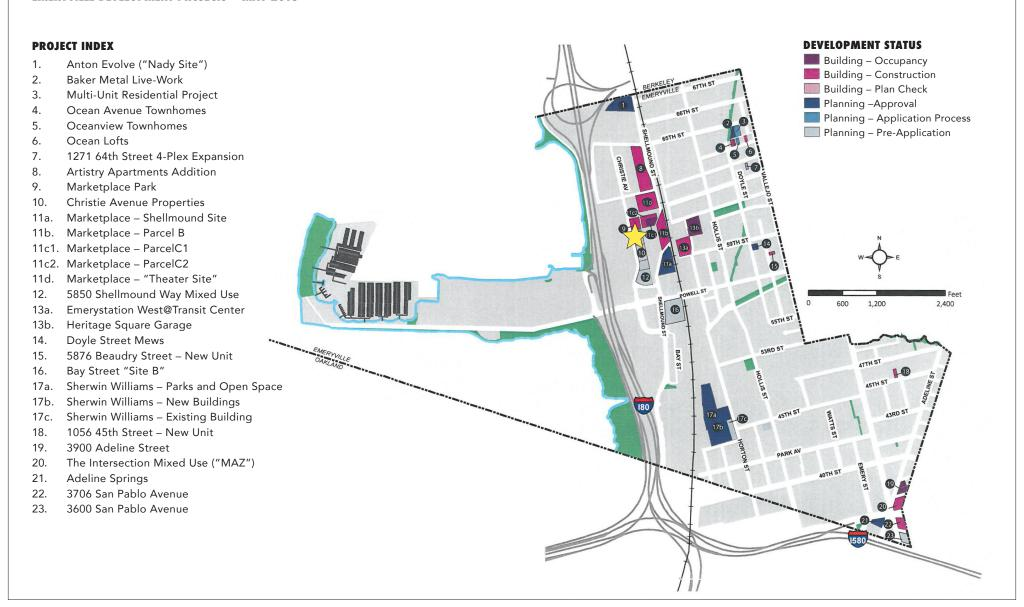
Peet's Coffee Corporate Headquarters

AC Transit

Metropolis Baking Co

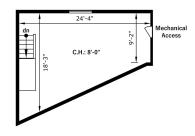


EMERYVILLE DEVELOPMENT PROJECTS - MAY 2018





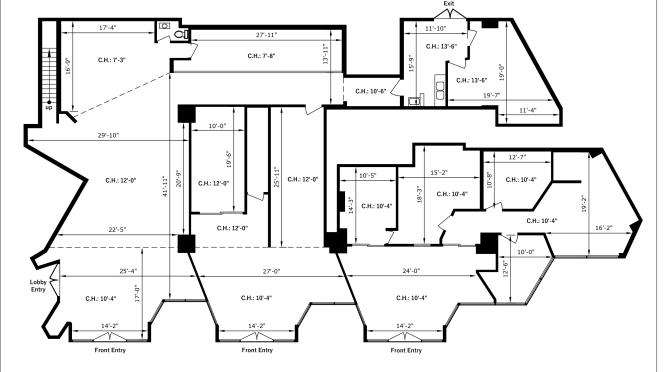
FLOOR PLAN



GROUND FLOOR COMMERCIAL UNIT







AERIAL VIEW



This drawing is intended to be used as an aid for planning. Though care was taken in drawing this floor plan, accuracy is not guaranteed.



NEIGHBORHOOD











The information contained herein has been provided by the owner of the property or other sources we deem reliable. We have no reason to doubt its accuracy, but we cannot guarantee it. All information should be verified prior to sale or leasing.